

## India Meteorological Department (Ministry of Earth Sciences)

## HOURLY UPDATE ON SEVERE CYCLONIC STORM '**TAUKTAE**' OVER SAURASHTRA

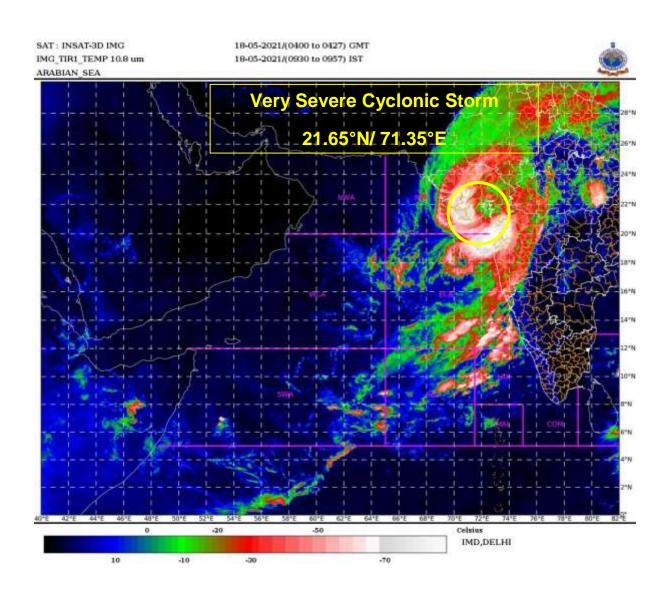
## **BULLETIN NO. 24**

DATE: 18-05-2021

TIME OF ISSUE: 1030 HRS IST

DATE/TIME (IST) OF	BASED ON 18-05-2021 (0930 HRS IST)
OBSERVATION	
LOCATION	THE SEVERE CYCLONIC STORM 'TAUKTAE' LAY CENTRED AT
LATITUDE/LONGITUDE	0930 HRS IST OF 18 <sup>TH</sup> MAY 2021 OVER SAURASHTRA, NEAR
	LAT. 21.65°N AND LONG. 71.35°E, ABOUT 205 KM SOUTHWEST
	OF AHMEDABAD, 125 KM SOUTH-SOUTHWEST OF
	SURENDRANAGAR AND 15 KM EAST-NORTHEAST OF AMRELI.
CURRENT INTENSITY NEAR CENTRE	105-115 KMPH GUSTING TO 125 KMPH
PAST MOVEMENT	SEVERE CYCLONIC STORM ' <b>TAUKTAE</b> ' MOVED NORTH- NORTHEAST WARDS WITH A SPEED OF 8 KMPH DURING PAST 06 HOURS.
FORECAST MOVEMENT AND INTENSITY	IT WOULD MOVE NORTH-NORTHEASTWARDS AND WEAKEN GRADUALLY INTO A CYCLONIC STORM DURING NEXT 03 HOURS.
FORECAST RAINFALL	LIGHT TO MODERATE RAINFALL AT MANY PLACES WITH HEAVY TO VERY HEAVY FALLS AT ISOLATED PLACES OVER GUJARAT REGION AND SAURASHTRA ON 18 <sup>TH</sup> MAY.
FORECAST WIND SPEED (KMPH)	GALE WINDS SPEED REACHING 105-115 KMPH GUSTING TO 125 KMPH LIKELY TO PREVAIL ALONG & OFF GUJARAT COAST AMRELI, BHAVNAGAR, BOTAD; 90-110 KMPH GUSTING TO 120 KMPH OVER DIU, GIR SOMNATH, JUNAGARH, KHEDA, BHARUCH, ANAND, SOUTH AHMEDABAD AND 60-70 KMPH GUSTING TO 80 KMPH OVER JAMNAGAR, PORBANDAR, RAJKOT & MORBI DURING NEXT 3 HOURS AND GRADUALLY DECREASE THEREAFTER. SQUALLY WIND SPEED REACHING 45-55 KMPH GUSTING TO 65 KMPH LIKELY TO PREVAIL ALONG & OFF DADRA, NAGAR HAVELI, DAMAN, VALSAD, NAVSARI, SURAT, SURENDRA NAGAR AND RAJKOT DISTRICTS AND 40-50 KMPH GUSTING TO 60 KMPH OVER DEVBHOOMI DWARKA & KUTCH TILL DURING NEXT 3 HOURS AND GRADUALLY DECREASE THEREAFTER.

FORECAST STORM	TIDAL WAVE ABOVE ASTRONOMICAL TIDE IS LIKELY TO
SURGE	INUNDATE COASTAL AREAS DURING NEXT 03 HOURS, AS PER
	DETAILS BELOW:
	ABOUT 1-2 METER (M) OVER ANAND, AMRELI, GIR SOMNATH,
	DIU & BHAVNAGAR, BHARUCH, SOUTHERN PARTS OF
	AHMEDABAD DURING NEXT 03 HOURS.
FORECAST FOR	ISOLATED HEAVY RAINFALL LIKELY OVER NORTH KONKAN
	DURING NEXT 06 HOURS.
COASTAL	SQUALLY WIND SPEED REACHING 45-55 GUSTING TO 65 KMPH
MAHARASHTRA	ALONG & OFF EXTREME NORTH MAHARASHTRA COAST AND
_	SPEED REACHING 40-50 GUSTING TO 60 KMPH ALONG & OFF
	REMAINING PARTS OF NORTH MAHARASHTRA COAST DURING
	NEXT 03 HOURS.
REALISED WEATHER	WIND REPORTED AT 0930 HOURS IST OF 18.05.2021:
REALISED WEATHER	BHAVNAGAR: 78 KMPH, AMRELI: 44 KMPH, DIU; 41 KMPH,
	RAJKOT: 44 KMPH, PORBANDER: 48 KMPH.
GUJARAT & DIU	RAINFALL IN CM (REPORTED DURING 0830 HOURS IST OF
	17.05.2021 TO 0830 HOURS IST OF 18.05.2021): BAGASARA
	(AMRELI DISTT): 21.2 CM, SURAT- 9.3 CM, DIU: 8.6 CM,
	BHAVNAGAR: 7.8 CM, AMRELI – 12.5, GIR GADHADA (GIR
	SOMENATH)-18.5, UNA (GIR SOMENATH): 17.5 CM, UMERGAM
	(VALSAD): 18.3 CM, SAVARKUNDLA (AMRELI): 16.7 CM,
	PALITANA (BHAVNAGAR): 15.8 CM, AMRELI (AMRELI); 131 CM,
	MAHUA (BHAVNAGAR): 12.8 CM, RAJULA (AMRELI): 12.7;
	KHAMBHA (AMRELI): 12.7 CM, BABRA (AMRELI): 12.7 CM,
	GADHDA (BOTAD): 10.5 CM, VISAVDAR (JUNAGARH): 9.7 CM,
	UMRALA (BHAVNAGAR): 8.5 CM, DHARI (AMRELI): 7.2 CM,
	BHAVNAGAR (BHAVNAGAR): 7.1 CM, JESAR (BHAVNAGAR): 6.8
	CM
	·····



OBSERVED AND FORECAST TRACK ALONGWITH CONE OF UNCERTAINTY OF VERY SEVERE CYCLONIC STORM "TAUKTAE" OVER SAURASHTRA BASED ON 0000 UTC OF 18<sup>TH</sup> MAY, 2021

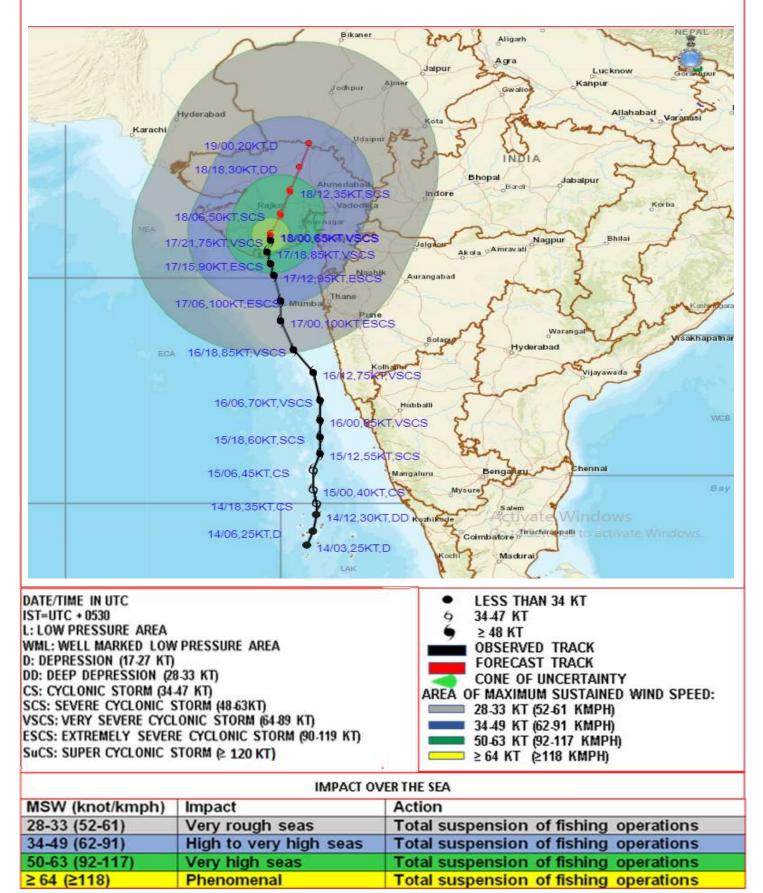


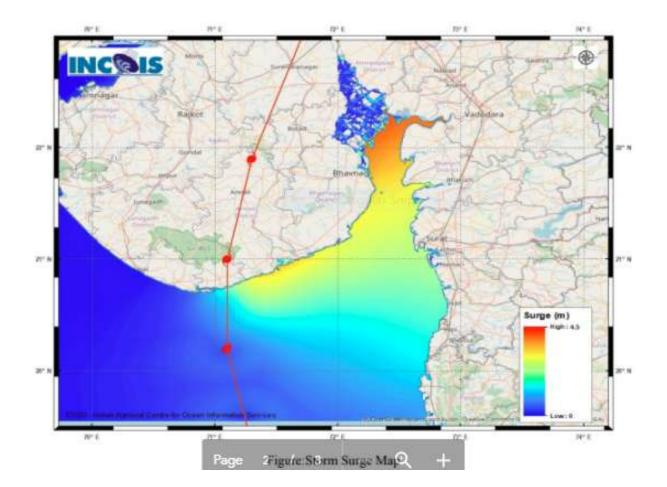
VSCS: VERY SEVERE CYCLONIC STORM (64-89 KT)

ESCS: EXTREMELY SEVERE CYCLONIC STORM (90-119 KT) SuCS: SUPER CYCLONIC STORM (≥ 120 KT) CONE OF UNCERTAINTY



OBSERVED AND FORECAST TRACK ALONGWITH CONE OF UNCERTAINTY OF VERY SEVERE CYCLONIC STORM "TAUKTAE" OVER SAURASHTRA BASED ON 0000 UTC OF 18<sup>TH</sup> MAY, 2021





STORM SURGE GUIDANCE FROM INCOIS BASED ON 0530 HRS IST OBSERVATIONS

STORM SURGE HEIGHT INFORMATION: Open with  Open with						
MANDAL/TALUK	DISTRICT	STATE / UNION TERRITORY	NEAREST PLACE OF HABITATION	STORM SURGE (m)	EXPECTED INUNDATION EXTENT (km)	
Khambhat	Anand	Gujarat	Mitli	3.0-4.5	Upto 9.15	
Bhavnagar	Bhavnagar	Gujarat	Narbad	3.0-4.2	Upto 2.90	
Rajula	Amreli	Gujarat	Patva	2.1-3.8	Upto 1.08	
Mundra	Bhavnagar	Gujarat	Vadgam	3.5-3.7	Upto 1.36	
Jafarabad	Amreli	Gujarat	Rohisa	1.9-3.5	Upto 0.23	
Vagra	Bharuch	Gujarat	Harinagar	1.8-3.4	Upto 0.88	
Mahuva	Bhavnagar	Gujarat	Gadhada	1.6-3.3	Upto 0.31	
Talaja	Bhavnagar	Gujarat	Talaja	1.6-3.2	Upto 0.39	
Bharuch	Bharuch	Gujarat	Kasva	1.9-3	Upto 0.19	
Hansot Mahal	Bharuch	Gujarat	Kantiyajal	1.7-3	Upto 4.41	
Olpad	Surat	Gujarat	Vansva	2.1-2.7	Upto 1.16	
Una	Junagadh	Gujarat	Una	0.8-2.7	Upto 0.56	
Hazira	Surat	Gujarat	Hajira Ina (ina)	1.8-2.6	Upto 1.33	
Chorasi	Surat	Gujarat	Bhimpor	0.8-2.5	Upto 2.31	
Navsari	Navsari	Gujarat	Borsi	1.5-2.4	Upto 0.64	
Gandevi	Navsari	Gujarat	Mendhar	1.9-2.1	Upto 1.26	
Valsad	Valsad	Gujarat	Malvan	1.6-2.1	Upto 0.51	
Daman	Daman	Duman and Diu	Daman	1.4-1.8	Upto 0.12	
Umargam	Valsad	Gujarat	Umargam	1.6-1.7	Upto 0.21	
Dahanu	Palghar	Maharashtra	Narpad	0.7-1.5	Upto 1.05	
Palghar	Palghar	Maharashtra	Akkarpatti	0.5-1.2	Upto 0.75	
Diu	Diu	Duman and Diu	Diu	0.9-1.1	Upto 0.32	
Vasai	Palghar	Maharashtra	Jalsar	0.6-1.1	Upto 1.13	
Weda	Thane	Maharashtra	Juchandra	1_1-1_1	Upto 0.21	
Borsad	Anand	Gujarat	Tithor	1.4-1.5	Upto 0.52	
Alibag	Raigath	Maharashtra	Ranjankhar Davali	0.3-0.9	Upto 1.90	
Bombay	Mumbai City	Maharashtra	Greater Bombay	0.7-0.9	Nil	
Kodinar	Gir Somnath	Gujarat	Chhara	0.4-0.8	Upto 0.32	
Panvel	Raigarh	Maharashtra	Gavhan	0.7-0.8	Upto 0.72	
Uran	Raigath	Maharashtra	Jasai	0.7-0.8	Upto 2.40	
Murud	Raigarh	Maharashtra	Borti	0.5-0.7	Upto 0.21	
Dapoli	Ratnagiri	Maharashtra	Tadachakond	0.4-0.5	Upto 0.11	
Mandangarh	Ratnagiri	Maharashtra	Danda	0.4-0.5	Nil	

## HEAVY RAINFALL WARNING FOR GUJARAT STATE TILL 0830 HOURS IST OF 19<sup>TH</sup> MAY

